



# 'A puzzle in 4D': integrating and archiving the resources of a long-term excavation project

Edeltraud Aspöck, Gerald Hiebel, Peter Andorfer, Matej Durčo DHA 2017, Innsbruck



Institut für Orientalische und Europäische









Institut für Orientalische und Europäische Archäologie

# A puzzle in 4D:

digital preservation and reconstruction of an Egyptian palace

Digital long-term preservation of resources from Austrian excavations at Tell el-Daba (Egypt)

- Funding: Austrian Academy of Sciences digital long-term preservation program (ÖAW/ACDH Digital Humanities) & ARIADNE (FP7-313193)
- February 2015 January 2020
- OREA & ACDH (Austrian Academy of Sciences)
- Case study to develop archaeology data archive at the Austrian Academy of Sciences

Cooperations with:

- Ludwig Boltzmann Institute ArchPro
- Chicago University
- Österreichisches Archäologisches Institut, Grabung Tell el Dab'a
- Archaeology Data Service
- PIN Scri Polo Universitario "Città di Prato"



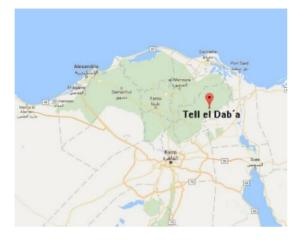
#### ÖAW ÖSTERREICHISCHE AKADEMIE DER WISSENSCHAFTEN

 $\mathcal{O}$ 

- Tell el-Daba, eastern Nile delta
- 12<sup>th</sup> 18<sup>th</sup> Dynasty (early second millenium BC)
- Wealthy society, contacts to eastern Mediterranean and Minoan culture
- Fieldwork since 1966 (88 campaigns)



Institut für Orientalische und Europäische Archäologie









## **ANALOGUE** documentation

### Photos

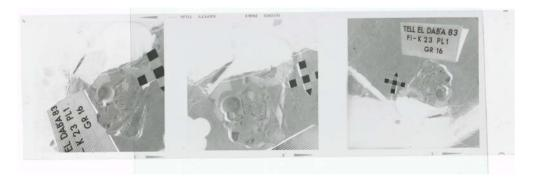
- 15 000 photos
- 200 000 photo negatives of which 1/3 are 6x6 negatives
- 45 000 slides

## Drawings

- find drawings: 15 200 pencil on cardboard
  + 8000 ink on cardboard
- 35 000 field drawings (plana, sections, details): colour pencils on millimeter paper
- 4500 plans, nearly all DIN A2 or A1: ink on tracing paper

### Written documentation

- 5 folders of excavation protocols 300 pages each
- Lists, find cards, etc.









## **DIGITAL** resources

### **TED Documentation Databases:**

• Since 2007: locus- & wall lists, inventory, protocols, wall painting fragments, stone tools, human remains, animal bones, botanic remains, seals

### Photos

• Photos: field- and finds-photos, since 2007

## Drawings

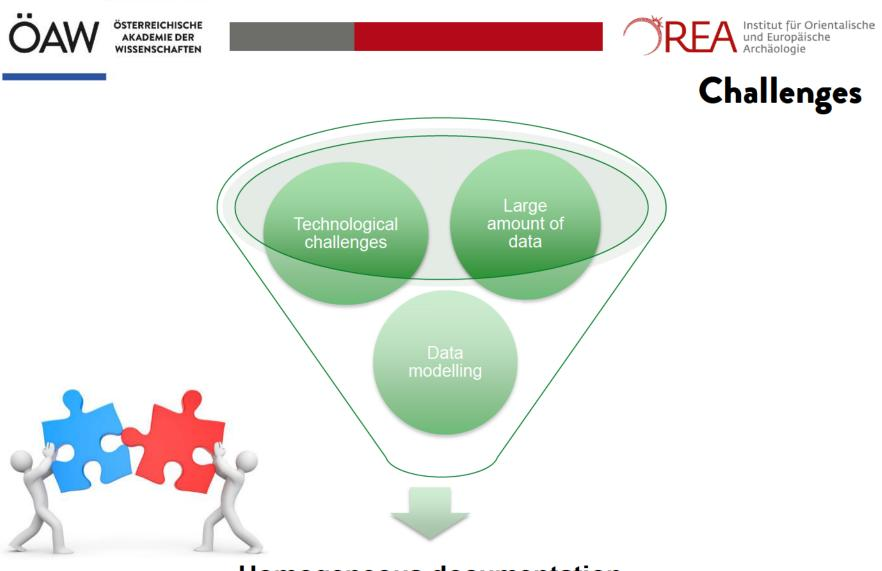
- AutoCAD Plans: fieldplans of some areas digitized
- Scans of finds drawings, since 2011 complete, before only occasionally

### Written documentation

- TED Documentation access database, since 2007 (protocol-, locus- &wall lists)
- Scans of inventories of Pottery and small finds (complete)

## Other

- Spreadsheets: specialist analysis (C14 measurements etc.)
- Geophysical surveys (geo-magnetic and geo-physics),
- GPS-plans, various maps
- Illustrator files: reconstruction drawings



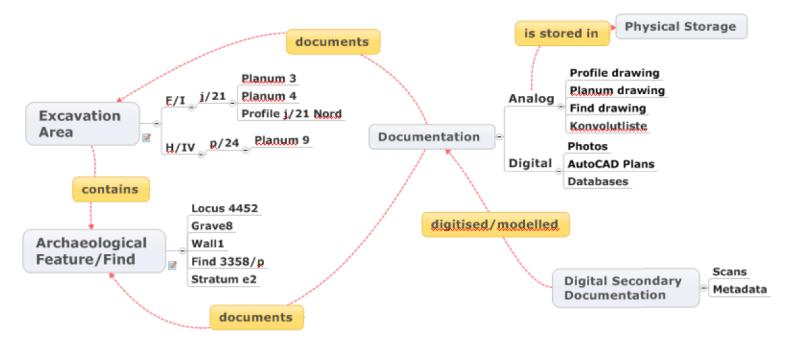
**Homogeneous documentation** 





# Data model: CIDOC CRM

- What questions do we want to answer with Metadata created from analog sources?
  - All documents of a specific excavation area or archaeological feature/find types (grave, wall, vase, ....) – or specific archaeological features/finds (e.g. grave 5 in area Area F/1)
  - All archaeological features/finds of a specific type in an excavation area (all



**AKADEMIE DER** WISSENSCHAFTEN



# Integration of Digital Sources Locus Databases

E/		Locus ID	Туре	Description				
Excavation Area	Profile j	Nummer -	Kategorie 🔻	Beschreibung				
	IV p/24 Planu Locus 4452 Grave8 Wall1 Find 3358/p Stratum e2	L6153	Schicht	Sandschicht, darauf Steinsplitter, vei				
		L6154	Schicht	Füllschutt, Lehmziegel, in Innenraun				
contains		L6155	Grube	flache Grube, schneidet in L6035 ein,				
		L6156	Grube	Grube, tief, mit Lehm gefüllt, Tonsch				
		L6157	Grube	Grube gerundet rechteckig, NNO-SS				
Archaeological Feature/Find		L6159	Treppe	Gestuckte Treppe, führte von L6106 r				
reature/Find		L6160	Raum	Gestuckter Boden, nördlich der Trep				
	Statumez							

#### **Inventory Database**

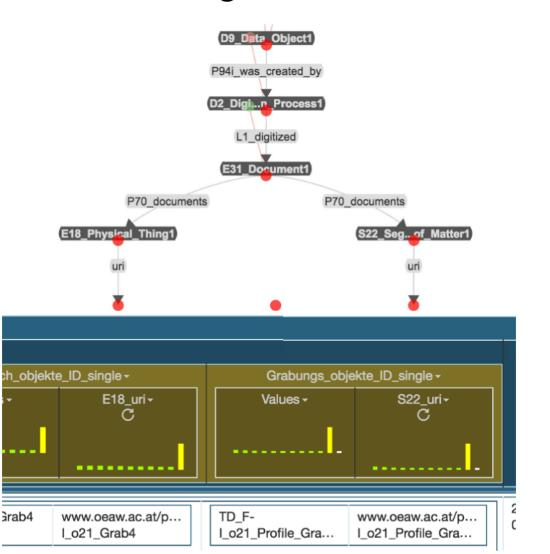
INVNR	РНОТО -	AREA -	t PL -	GI 🚽	FINDN +	DA1 -	ТҮРЕ 👻	ZN -	WA -	FAB -	FEINI -	TECH -	BODE! -	BR 👻	HA -	ME -	HD -
0178	2783/05	All-l12		2	bur 3	E1	TEY krug	66/034	SPI	Id	f	W2	W gef	re	3	2.8	1.2
0179		All-l12		2	bur 3	E1	TEY krug	66/036	SPI	Id	f	W2	W gef	re	3	2.7	1.2
0180	2783/06	All-l12		2	bur 3	E1	TEY krug	66/034	SPI	Id	vf	W2	W gef	re	3	2.7	1.3
0181	2783/07	All-l12		2	bur 3	E1	TEY krug	66/034	SPI	Id	f	W2	Wgef	re	3	2.8	1.3
0182	2783/08	All-l12		2	bur 3	E1	TEY krug	66/034	SPI	Id	f	W2	W gef	re	3	2.8	1.3
0183	2783/09	All-l12		2	bur 3	E1	TEY krug	66/034	SPI	Id	vf	W2	Wgef	re	3	2.7	1.4
0184	2783/10	All-l12		2	bur 3	E1	TEY krug	66/039	SPI	Id	f	W2	W gef	re	3	2.75	1.2





## Metadata/digital data conversion

- Transform Excel/digital data(databases) to CIDOC CRM and extensions using Karma tool
- Integrate data of different sources (Field Drawings, Fotos, Controlled Vocabularies, Archiving System,...)
- Ingest into triple store and/or to the repository

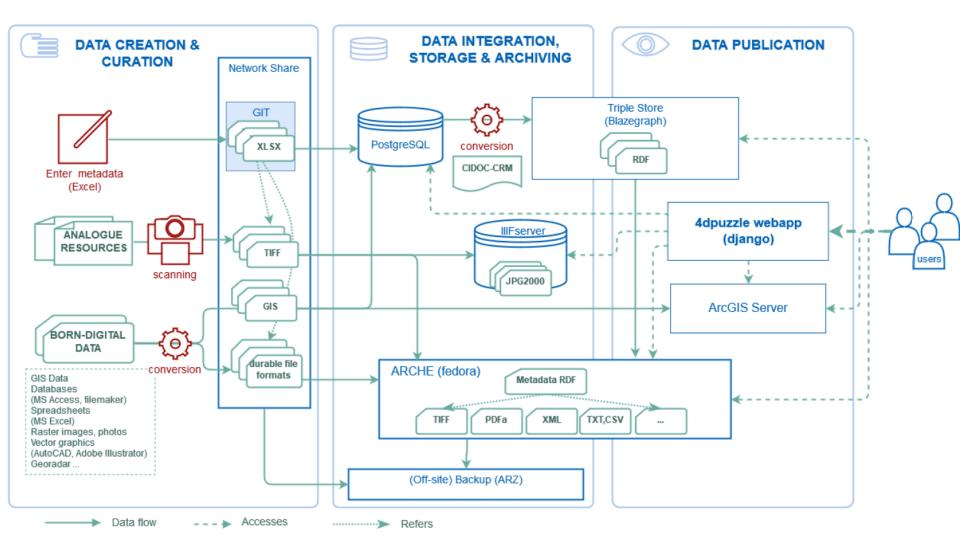






TREA Institut für Orientalische und Europäische Archäologie

## Architecture







# **Repository - ARCHE**

#### https://arche.acdh.oeaw.ac.at

- Based on Fedora 4
- (Major changes between Fedora versions 3 and 4, v.3 EoL 2015)
- + own implementation in PHP (<u>https://github.com/acdh-oeaw</u>)
- + own custom metadata schema with support for (and mapping to) other formats

=> More on the repository in separate presentation: Tomorrow, 18:00 @ Session: Archiving



HOME ABOUT THE PROJECT - DIGITAL ARCHIVE - TELL EL-DABA 4D -



## A Puzzle in 4D - Tell el-Daba

The project A Puzzle in 4D aims to provide digital long-term preservation for the rich archaeological resources of the Austrian excavation Egypt. Since 1966, Austrian excavations took place at Tell el-Daba (TD) in Egypt, an archaeological site revealing evidence from a society wi of the eastern Mediterranean dating to the 12th to 18th dynasties (early second millennium BC). After 50 years of fieldwork campaigns, 1 (Austrian Academy of Sciences) contains a huge and heterogeneous resource of digital and non-digital photographs, plans, drawings and



In the A Puzzle in 4D project we prepare the archaeole excavations for digital long-term preservation and a analysis based on international standards. Large part made available open access online for researchers of The project is a case study for the developmen archaeological data at the ÖAW ACDH (Austrian Acao Center for Digital Humanities

On this website you will find information about the w



Digital Archive / Explore TD resources / Search all field drawings / field drawing TD\_FZ\_1026

## field drawing: TD\_FZ\_1026

document id	TD_FZ_1026
document type 0	Feldzeichnung
document subtype 0	Planum
scan	https://4dpuzzle-iiif.acdh.oeaw.ac.at//TD_FZ_1026TD_F-I_j21_Planum1/info.json
site	TD
area 🔁	F-I
square trench	j21
planum 🔁	1
perspective of drawing	
stratum comment	
drawn by	
year	1979
season	Н
month	
scale	1:50
paper type	Millimeterpapier
archaeological object ()	
excavation object 1	TD_F-I_j21_Planum1







## Creation of the digital archive



documentation and digitizing processes.




Figure 2: Scanning over-sized plans. (© copyright ÖAW/ACDH)

#### 🙆 Image Gallery









The TD archive at OREA holds a large quantity of analogue and digital resources which document the process of archaeological fieldwork and the archaeological discoveries that were made. For the digital archiving of these resources, we had to create a data model that represents the relationships between the information in the analogue and digital documentation, the actual archaeological evidence, the process of excavating this evidence and, of course, of us digitizing and processing the resources (**Fig 1**). We have used an ontology to represent this complex network of information.

The CIDOC CRM ontology is an ISO standard for cultural heritage documentation. Using this ontology does not only allow us to create the complex relationships that we need for our data model, but it also enables the data to be encoded in a machine-readable format. This is important if other computers want to access the information from the TD archive.

The preparation of the analogue resources for digital long-term preservation includes the digitization of resources, for example the scanning of paper records such as field drawings and the creation of metadata for the scan (**Fig 2**). Metadata can be information about the content depicted or described on the analogue resources, characteristics of the information carriers and/or information on the digitisation process. Depending on the future use of the digitised resources a set of Metadata is defined and presented in a standardized way, in our case the organisation of the metadata follows the standards set by the CIDOC CRM ontology. Typical metadata records in the A Puzzle in 4D for a digitised photo of a find are for example the inventory number of the find, the date when the photo was made and information about the scanning. The metadata about the finds include information about the type of find, the dating of the find and the find spot. The relationships that we have created between the different types of metadata allow a complex querying of the archive.

When the files are ready for long-term preservation, they will be imported into the data repository ARCHE. ARCHE is the data archive that is currently set up at the ÖAW ACDH.

For more information on our data model, the use of CIDOC CRM, the digitization workflow and the system architecture please continue reading here:

- Metadata and semantic enrichment
- Digitisation of Tell el-Daba resources
- Data integration, storage, archiving and open access

#### Puzzle in 4D - Tell el-Daba, Area F-I, square j-21

...

...

...

A Puzzle in 4D, OREA and LBI ArchPro

?

œ

° ...

#### ≂ Operationale Layer TD\_FI\_j21\_Phases A (1 von 14) ... Information\_points\_TD\_E3 Phase\_TD\_A ... Oven Phase\_TD\_E1-D2 ... During this phase a series of ovens were constructed against the eastern wall of an Tunn Phase\_TD\_E2 earlier "Totenhaus." It was constructed of ... mud and protected at the outside with mud bricks and mud-brick fragments to Phase\_TD\_E3 preserve the heat. The inner mud core was ... fired due to cooking activities. A small bench to its south was maybe used as a a Phase\_TD\_F ... work or storage surface. Finds of bronze moulds close by indicate that these ovens Phase\_TD\_G3-1 occasionally were also used as smelting ... furnaces. Phase\_TD\_G4 ... TD\_E3 Phase ID Phase\_TD\_H TD\_F-I\_b2 Stratum ID ... <u>Zoomen auf</u> Phase\_TD\_N ... TD\_FI\_j21\_Photographed\_areas ...

✓ TD\_FI\_Excavation\_objects TD\_FI\_j21\_digitised\_Archaeological\_features TD\_FI\_j21\_Field\_drawings

▶ 🗸

▶ 🗸

▶ 🖌

▶ 🖌

▶ 🗸

▶ 🗸

World Topographic Map

Satallita imaga viou



### Tell el-Daba F/I palace



This scan shows a wooden model of the palace of area F/I, which was produced for the exhibition "Pharaonen und Fremde" at the Vienna city hall in 1994. The model is based on the field documentation of this building, which was excavated between 1979 and 1989. It shows the palace of area F/I in its final stage, just before this building was abandoned.

Explore More

#### Wooden reconstruction of Phase Model of Tell el-Daba F/I palace



Loading the application could take a few minutes, depending on your internet access. If your browser has not enough memory, please close all other tabs of your browser, restart it and reload the application.

#### Internet Explorer is not supported.

This reconstruction of the palace of area F/I from Tell el-Daba provides the user with the possibility to understand the architecture of this building complex. as well as its chronological development.

Explore More

#### Walkthrough Tell el-Daba F/I palace



Loading the application could take a few minutes, depending on your internet access. If your browser has not enough memory, please close all other tabs of your browser, restart it and reload the application.


#### Internet Explorer is not supported.

#### Navigation

First Person Mode: Navigate with the arrow keys or the letter keys W, S, A, D to move and use the mouse to look around. Fly Mode: Use the left mouse button to orbit and the mouse wheel to zoom in and out. Flood Terrain: Klick to see the Nile flood.


Explore More

#### Virtual reconstructions of 3D GIS online tombs and a cellar



#### The 3d models will be completed October 2017.

Two tombs and a cellar have been reconstructed using field drawings, protocols and photos. Each reconstruction shows the field documentation, a reconstruction of the in situ evidence (i.e. how it looked like when found at excavation) and an idealised reconstruction (how it may originally have looked like).




#### The 3d GIS will be completed January 2018.

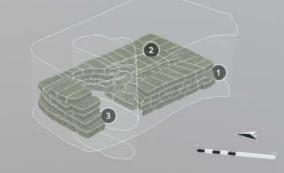
The 3D GIS will show a reconstruction of the complex layers of archaeological objects of area F/I, square trench j/12.



Explore More

**3D-model Tell el-Daba area F/I j21 tomb 8** by ORIA digitArch















- Analysis and modelling of digital resources
- Preparation of digital resources for long-term archiving
- Further develop front end user interface to include more resources and enhence query capabilities
- Complete online presentation of GIS data and 3D models





Institut für Orientalische und Europäische Archäologie

## Thank you for your attention!

